

Journal of Urban and Environmental Engineering, v.6, n.2, p.48-56

ISSN 1982-3932 doi: 10.4090/juee.2012.v6n2.048056 Journal of Urban and Environmental Engineering

www.journal-uee.org

THE PROPOSED ALUMINA INDUSTRY AND HOW TO MITIGATE AGAINST THE RED MUD FOOTPRINT IN GHANA

S. K. Y. Gawu^{1*}, E. E. Amissah² and J. S. Kuma³

¹Department of Geological Engineering, Kwame Nkrumah University of Science and Technology, Ghana ²Department of Materials Engineering, Kwame Nkrumah University of Science and Technology, Ghana ³ Department of Geological Engineering, University of Mines and Technology, Ghana

Received 14 April 2012; received in revised form 22 May 2012; accepted 01 June 2012

Abstract: Bauxite tailings, also known as red mud, are often generated in vast quantities by extracting alumina from bauxites. The relatively complex composition of the red mud, an insoluble residue from bauxite processing, coupled with its fine particle size distribution, high pH, poor settling properties and some toxic rare metal associations, make its disposal problematic. Two locations are being considered for the sitting of a bauxite refinery in Ghana. Since large quantities of tailings is expected to be produced at a selected site efforts need to be geared towards its management to ensure that the red mud footprint is not repeated in Ghana as happened elsewhere. This paper considers the two proposed sites and applies a site ranking criteria to identify the most suitable site, as well as an environmentally suitable disposal technology based on the selected site conditions and the general red mud characteristics. This study could serve as a sustainable development approach in site selection and the choice of disposal technologies.

Keywords: Bauxite; red mud; thickened tailings; slurry impoundment; rheology

© 2012 Journal of Urban and Environmental Engineering (JUEE). All rights reserved.

^{*} Correspondence to: S.K.Y Gawu, Tel.: +233 244 067804; Fax: +233 3220 60317. E-mail: skygawu@yahoo.com

INTRODUCTION

Bauxite is a naturally occurring raw material used for the production of alumina which may be further refined to aluminum. In Ghana the main bauxite deposits are found in Awaso, Kibi, Mt. Ejuamena and Nyinahin as shown in **Fig. 1**. The total estimated reserve base of bauxite in Ghana stands at 554 million metric tons with the Awaso deposit producing and exporting bauxite mainly to Europe since 1942. Although alumina production is not done in Ghana, there is now a serious discussion of setting up such a processing plant.

The government of Ghana has signed two separate memorandum of understanding with (MOU) Aluminium Company of America (ALCOA) and Aluminium company of Canada (ALCAN) to explore the feasibility of developing a bauxite mine from Ghana's bauxite deposit, and refinery with a production capacity of about 1.5 to 2 million tons of alumina per annum as indicated by Achiaw (2005). It is being contemplated that the bauxite will be mined and hauled to either Tema or Sekondi-Takoradi for processing due to existing infrastructure (i.e., habour, rail transport, etc) in these cities.

Bauxite is a residual deposit formed by the weathering of source rocks with appropriate climatic conditions. As such the minerals formed during weathering are generally fine grained, sometimes poorly crystalline with large surface area that may be dissolved or modified by mild chemical treatments. Hence the tailings (also colloquially referred to as 'red mud') expected to be generated by a bauxite refinery may have peculiar characteristics that could be deleterious to the environment if not well managed. The characteristics include extremely fine particle size distribution, high suspended solids content, high pH (from the use of caustic soda in digestion) and dissolved metal content. The detrimental environmental effects of these characteristics may include dust pollution, increase in turbidity and pH of receiving water bodies and the migration of dissolved metals into surface water and groundwater.

Large scale environmental pollution caused by red mud in countries such as Brazil, India, Hungary and Jamaica are noteworthy in appreciating and evaluating these environmental impacts. For instance in Jamaica, readings from domestic water wells, in communities around these tailings impoundments, have indicated high pH and dissolved metal concentrations (Anon, 1995). Lake Batata in Brazil has also been inundated with bauxite tailings (Anon, 1995). However, the choice of a favourable disposal site and the disposal technology adopted may either aid or ameliorate these known impacts. Therefore it would appear that the disposal of the waste that will be created by the refinery is probably one of the most critical environmental factors to be considered in the sitting of the refinery (Momade, 2007).

In the extraction of alumina from bauxite, refinery tailings (red mud) are generated in vast quantities. The tailings are generated as slurry of about 20% solids content. Depending on the quality and mineralogical composition of the bauxite processed, as well as, the digestion technology and the efficiency of the mud washing unit, between 1 to 2.5 tons of dry bauxite residue is generated per ton of alumina produced (Anon, 1998; Nguyen & Boger, 1998). With an estimated production capacity ranging from 1.5 to 2 million tons of alumina per annum the amount of tailings solids to be generated is about 5 million tons per annum or about 13000 tons per day.

The design of tailings impoundment depends on the quantity and individual characteristics of the tailings produced, as well as, climatic, topographic, geotechnical characteristics of the disposal site and the regulatory requirement (Anon, 1994; Fourie, 1999).

In this paper, a review of the likely tailings characteristics to be generated by the refinery based on the chemical composition of Ghana's bauxite deposits was conducted. A site comparability study was used to rank the best site based on a review of meteorological and environmental geological data as well as socioeconomic conditions of the Tema Municipal Assembly (TMA) or Shama-Ahanta East Metropolitan Assembly (SAEMA) in the Sekondi-Takoradi area. Two tailings disposal technologies were also assessed to help identify an environmentally suitable disposal site, as well as, the most suitable disposal technology.

METHODOLOGY

Secondary meteorological and geological data were obtained from various sources including the Environmental Protection Agency (EPA), Volta Aluminum Company (VALCO), Ghana Geological Survey Department, Soil Research Institute of Ghana and the Meteorological Department of Ghana. Data obtained were studied and information gathered was used in the determination of a suitable disposal technology for red mud. Visits to the study areas for personal observations of the terrain, water sources and usage as well as land use were also conducted. The study also reviewed the characteristics of red mud (bauxite tailings), and the process liquor associated with it, to ascertain their suitability for a particular disposal technology as well as the likely environmental impact associated with its disposal. The general site characteristics of the study area were also examined. These assessments were done using a worse case scenario analysis. A site comparison criterion was used to compare the proposed sites and a technology compatibility test was also used to determine the best disposal technology.

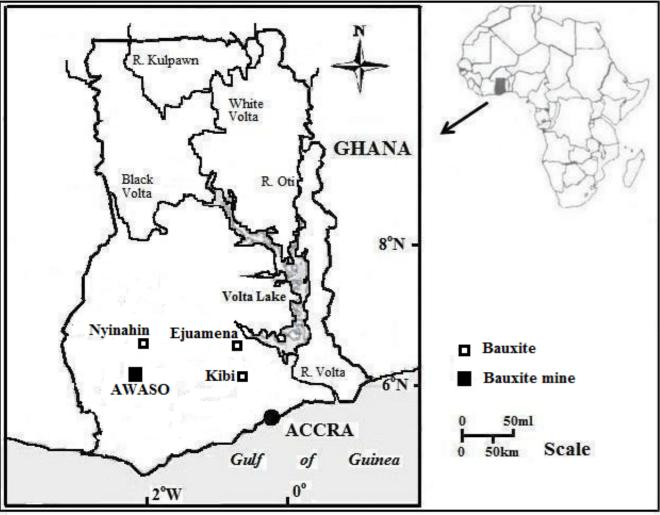


Fig. 1 Sketch map showing the location of the four major Ghanaian bauxite deposits.

Compositions of Kibi and Awaso bauxite deposits

The compositions of the Kibi and Awaso bauxite deposits, both classified as lateritic bauxite, have been investigated by various groups such as Momade (1991), Gawu & Dzigbodi-Adjimah (1993), and Gawu (1997). **Table 1**, derived from Momade (1991) and Kesse (1985) presents the chemical composition of samples from four selected pits of the Kibi deposit together with an average sample according to ALUTERV-FKI whilst the major oxides, namely Al₂O₃, Fe₂O₃, SiO₂ and TiO₂

are distributed in various mineralogical phases in **Table 2** (Momade, 1991). **Table 3** shows the average of the bulk chemical compositions of samples from the various profiles of the Awaso (Ichiniso) bauxite deposit (Gawu, 1993). The compositions shown in **Tables 1–3** demonstrate that bauxite varies in composition very considerably. This variation is further exposed in **Table 4** which shows the average chemical composition of some samples of Ghana's bauxite deposits (Kesse, 1985).

	Table 1. Chemical compo	osition (wt %) of bauxite sam	ples from four	pits and an average sam	ple (ALUTERV-FK	I) of the Kibi deposit
--	-------------------------	-------------------------------	----------------	-------------------------	-----------------	------------------------

Component	Sample 1	Sample 2	Sample 3	Sample 4	Average Sample
SiO ₂	4.5	1.0	5.2	1.8	2.5
TiO ₂	3.7	4.1	2.8	4.0	3.3
Al_2O_3	45.6	56.5	46.0	53.7	46.6
Fe ₂ O ₃	22.1	8.4	18.3	13.8	22.5
CaO	0.05	0.05	0.05	0.05	0.03
MgO	0.06	0.02	0.05	0.04	0.02
MnO	0.02	0.12	0.03	0.01	0.03
V_2O_5	0.15	0.11	0.11	0.13	0.12
P_2O_5	0.19	0.01	0.14	0.15	0.17
LOI	22.1	27.5	27.2	24.2	24.6

Component	Sample 1	Sample 2	Sample 3	Sample 4	Average Sample
Al ₂ O ₃ in Gi	31.9	42.0	36.1	40.0	38.5
in Beo	8.4	12.5	4.8	9.8	4.0
in Di	0.3	0.2	0.2	0.5	0.6
in K	2.8	0.9	3.4	1.4	1.6
in Goe	2.0	0.8	1.5	1.8	1.6
in Hm	0.2	0.1	0.2	0.2	0.3
Fe ₂ O ₃ in Goe	11.2	5.5	9.7	9.9	9.1
in Hm	10.9	2.9	8.6	3.9	13.4
SiO ₂ in K	3.4	1.0	4.0	1.8	1.9
in Q	1.1	-	1.2	-	0.6
TiO ₂ in Ana	2.6	2.4	2.4	3.2	2.9
in Ru	1.1	1.7	0.4	0.8	0.4

 Table 2. Distribution of major oxides (wt %) in the various mineralogical phases in bauxite samples from the four pits and an average sample (ALUTERV-FKI) of the Kibi deposit

Gi: gibbsite; Beo: beohmite; Di: diaspore; K: kaolinite; Goe: goethite; Hm: haematite; Q: quartz; Ana: anatase; Ru: rutile.

 Table 3. Major (wt %) and trace element (ppm) composition of bauxite samples from different litho-units in the lateritic profile of the Awaso (Ichiniso bauxite) deposit (Gawu, 1993)

Litho-units	SiO	\ \		l_2O_3	Fe ₂ O ₃	CaO	MgO)	MnO	K ₂ O	Na ₂ O	P_2C). 1	LOI	SUM
		-	-		-		0				2				
Ferruginous Laterite ¹	1.14			3.57	43.27	0.07	0.01		0.01	0.2	0.27	0.13		9.87	99.92
Siliceous Bauxite ²	3.65	1.36		0.94	2.78	0.06	0.01		0.01	0.02	0.02	0.06		1.09	100.02
Laterite ³	0.60	1.57	' 3'	7.71	37.79	0.04	0.02		0.01	0.24	-	0.08	3 2	1.92	99.98
Aluminious Laterite ⁴	0.53	1.13	4.	3.86	30.43	0.09	0.04		0.01	_	0.03	0.06	5 2	3.68	99.87
Ferruginous bauxite ⁵	0.73	1.74	5	9.36	7.49	0.08	0.02		_	0.1	_	0.1	3	0.33	99.97
Bauxite ⁶	0.3	1.83	6	1.21	4.59	0.05	0.01		-	0.05	0.01	0.07	7 3	1.74	99.80
Lithomarge ⁷	42.0	1.47	4	0.7	0.74	0.01	0.03		0.01	0.2	0.02	0.05	5 1	4.73	99.98
Altered Phyllite ⁸	54.2	0.55	1.	3.62	24.22	0.17	0.1		_	1.42	1.15	0.16	5 4	.33	99.99
	Ba	Be	Co	Cr	Nb	Ni	Pb	Rb	S	Sn	Sr	V	Zn	Zr	Y
Ferruginous Laterite ¹	27	0.6	52.8	344	32	43.7	83.2	13	44	347	24	538	51	402	31
Siliceous bauxite ²	-	0.9	33.4	345.5	5 -	19.4	110.7	-	-	121	_	_	24.1	266	37
Laterite ³	36	0.7	27.6	542	25	39.5	7.2	11	_	374	37	477	81.2	394	35
Aluminous Laterite ⁴	_	2.2	50	295	12	83.5	98.1	9	137	328	32	284	124	340	20
Ferruginous bauxite5	79	0.7	32.9	542	20	19.7	119	5	16	212	133	186	83.9	263	47
Bauxite ⁶	34	0.8	39.1	510	21	18.2	86.6	3.9	85.3	130	36.4	100	28.7	421	53
Lithomarge ⁷	69	1.6	26.4	233	15	96.3	27.7	11	12	9	30	54	31.8	499	43
Altered Phyllite ⁸	344	1.7	35.1	123	3	51.7	23.9	57	32	169	163	82	67.1	150	18

¹-average of **5** samples; ²-average of **3** samples; ³-average of **2** samples; ⁴-average of **4** samples; ⁶-average of **7** samples; ⁷-average of **5** samples; ⁸-average of **2** samples.

 Table 4. Average chemical composition of some Ghanaian bauxite

 samples (Kesse, 1985)

samples (Kesse, 1985)	
Component	Composition (wt %)
LOI	15 - 20
Al_2O_3	48 - 52
Fe_2O_3	19 – 23
SiO_2	< 6.5
TiO ₂	< 5
P_2O_5	~ 0.5
V_2O_5	~ 0.05
CaO	< 0.8
MgO	< 0.3

Bauxite tailings (red mud) characteristics

The type and concentration of the chemicals present in the mud depends on the composition of the bauxite ore and the digestion technology. The red mud that can be generated after the extraction of alumina from bauxite ores would generally contain significant amounts of iron oxide, hematite, or iron oxide hydroxide, goethite, if not digested well; sodium aluminium hydrosilicates depending on the amount of silica-containing minerals and their reactivity; calcium aluminium hydrosilicate as desilication products and sodium titanates from the rutile or anatase contents. It may also contain trace amounts of elements such as barium, boron, cadmium, chromium, cobalt, gallium, vanadium, scandium, arsenic, lead, as well as radionuclide (Nguyen & Boger, 1998).

The process liquor is highly alkaline which is caused by caustic soda (NaOH) used in the Bayer process for bauxite digestion. The supernatant removed from most red mud facilities have been found to have a pH of around 11.6 (Anon, 1998). The alkaline nature may limit plant and animal growth when spilled because the leachate from red mud has the capability of dissolving and leaching plant nutrients from soils (Anderson & Haupin, 1978; Nemerew, 1978). There is the potential for leachate from the mud to contain or dissolve heavy metal constituents which when released to groundwater resources could cause impacts through various pathways depending on the site specific conditions.

Particle size distribution of red mud

Fourie (1999) and Nguyen et al. (1998) in collaboration have intimated that generally, red mud has fine particle size distribution ranging from clay through fine silt with a small percentage of fine sand. These characteristics have been attributed to the bauxite ore and the extraction process. Figure 2 from Fourie (1999) shows particle size envelopes for typical mineral processing residues. Red mud, unlike other tailings such as copper, tin, diamond or gold tailings, has extremely fine particle size distribution with high clay contents due to the high degree of weathering and to some extent the extraction process. The particle size distribution of red mud is less than 0.1mm with high clay content that has hydrophilic properties. Studies by Vick (1983) and (Anon, 1994) indicate that clayey tailings have low effective strength, very poor permeability with a high plasticity index. Red mud which falls within this class of tailings characteristics could cause drainage problems if slurry impoundment methods are employed to contain it. These factors affect the phreatic surface in the embankment which affects its stability.

Site assessment

The study was conducted in two municipal assemblies, namely, Tema Municipal Assembly (TMA) or Shama-Ahanta East Metropolitan Assembly (SAEMA) with existing basic infrastructure required for the setting up of a bauxite refinery in Ghana. A scoring and staring system as shown in Table 5 was used to summarize how negative or positive a particular site criteria limits or enhances the possible development of the tailings disposal facility. Comparison of the suggested locations was based on identified environmental criteria based on data reviewed from which Table 6 was compiled. A site was scored a point ranging from 1-5 with a higher mark indicating that the sitting of the tailings disposal facility had a low disturbance to the environment. A record sheet was used to record the basic reasons that informed each score.

It can be deduced from **Table 6** that, overall the SAEMA site, from a geo-environmental and environmental perspective scored the highest (i.e. stars)

and hence a more favourable site as compared to TMA. Identified drawbacks in the SAEMA could be mitigated with design or choice of disposal technology.

Site specific factors for the two proposed locations

The main benefit of the Shama-Ahanta East Metropolitan (SAEMA) location is that it has no known significant geological drawback in terms of seismicity unlike TMA where the area is located in a seismically active zone. Also the underlying bedrock is mainly the Birimian meta-volcanic rocks which are generally massive and impermeable. The topography is such that relatively less constructional material would be required to construct a tailings storage facility as compared to the TMA location. It has a comparatively lower population density and the cost and demand for land is relatively lower than that of the TMA location. The SAEMA location has a fairly good transportation network with the western rail line still operational hauling bauxite from Awaso to the Takoradi Habour. The cost of upgrading the western corridor railway will as a result be less than that of the TMA site. Moreover, recent development in the Tano Basin with oil and gas production projected by the last guarter of 2010 could provide the energy resources required for the project. The drawbacks to the SAEMA location are that the Birimian formation is known to contain high quality groundwater resource and it is also considered as one of the most important mineral bearing formations of the country (Anon, 1993).

The main benefits of the Tema Municipal Area (TMA) site are that the location is closest to the aluminium smelter (VALCO) and transportation cost implications will be reduced as compared to SAEMA. The underlying bedrock is the Dahomeyan gneiss which is generally impermeable and massive with few joints which serve as barriers to groundwater contamination.

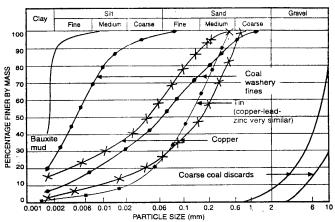


Fig. 2 Particle size envelopes for typical mineral processing residues

0. 1		g and staring system for instant visual impression of the overall best choice
Star code	Score	Explanation
dddddddddddddddddddddddddddddddddddd	5	Development activity is encouraged as it will resolve an existing environmental constraint
****	4	Development is acceptable as there are no potential environmental issues or constraint.
፟፟፟፟፟፟፟፟፟፟፟፟	3	Potential environmental issues and development needs mitigation measures to ensure environmental safety.
፟፟፟ፚ	2	Problematic due to known environmental constraint.
☆	1	There is an absolute environmental constraint to the development.

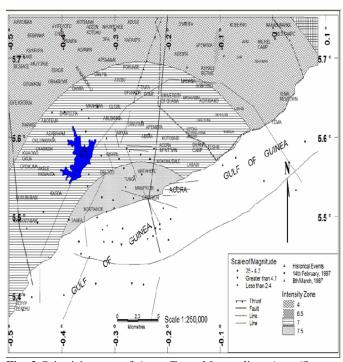
Table 5. Scoring and staring system for instant visual impression of the overall best	choice
--	--------

			Geological Characteristics
Criteria	SAEMA	TMA	Reason for Score
Presence of Geological drawbacks (Seismicity of site)	4 አ ኳ ኳ ኳ	2 मॅमे	The main drawbacks are that the TMA area lies in an active seismic zone (Fig. 3) with known faults whiles the SAEMA site is basically stable and therefore sitting the TSF favours SAEMA.
Topography, surface hydrology and drainage	4	3 ፟፟፟፟፟፟፟፟፟፟፟፟፟ አ፟፟፟	The topography and hydrology of the SAEMA study area indicate a well drained area with the Whin river and the Pra river as compared to the TMA area which is generally low lying and flat with little or no pronounced outcrops. In the event of extreme weather conditions the TMA site will be more susceptible to flooding and most TSF may fail under such conditions when not properly managed and therefore sitting the TSF favours SAEMA.
Groundwater quality and quantity	2 አ አ	4 ^{ጵጵጵጵ}	The groundwater quality in the SAEMA area is better than that of the TMA area and therefore sitting the TSF favours TMA. Groundwater in the TMA possesses saline characteristics, with salinity being more pronounced near the coast.
Underlying mineral potential	3 ፟፟፟፟፟	4 ፟፟፟፟፟፟፟፟፟፟፟፟፟፟፟፟፟፟፟፟፟፟	The SAEMA area is underlain in part by the Birimian system and associated granitic complexes that are considered as one of the most important minera bearing formations of the country (Anon, 1993) and therefore sitting the TSF favours TMA.
Bedrock permeability	4 ፟፟፟፟፟፟፟ ፟፟፟፟፟፟፟፟፟፟፟፟፟፟፟፟፟፟፟፟፟	4	Both sites are underlain mostly by rocks that can be impermeable, namely the Birimian for SAEMA and the Dahomeyan for TMA.
			Meteorological Characteristics
Criteria	SAEMA	TMA	Reason for Score
Rainfall / precipitation	3 ፟፟፟፟፟ ፟፟፟፟፟፟	4 \$\$	The TMA area lies in the coastal savannah zone which is the driest climate zone with average annual rainfall of 810mm whiles the SEAMA area lies within the wet tropical rain forest zone with average annual rainfall of
Prone to flooding	4 አ ጵ ጵ ጵ	2 ¥¥	1905mm and therefore sitting the TSF favours TMA. The topography and hydrology of the SAEMA study area indicates a well drained region by the Whin and the Pra rivers as compared to the TMA area which is generally low lying and flat with little or no pronounced outcrops. In the event of extreme weather conditions the TMA site will be more susceptible to flooding and most TSF fail under such conditions and therefore sitting the TSF favours SAEMA.
<u>a :- :</u>			Socio-economic Conditions
Criteria	SAEMA	TMA	Reason for Score
Population density	3 ###	2 ##	The TMA area has a higher population density than the SAEMA area and therefore sitting the TSF favours SAEMA.
Cost of land	4 ፟፟፟ ፟፟፟፟፟፟፟፟፟፟፟	2 ***	Demand and cost of land in the TMA area is higher than that of the SAEMA area and therefore sitting the TSF favours SAEMA.

Table 6 Continuation

			Table 6. Continuation
Potential for agriculture Proximity to nature conservation	2 ##	2 **	Both SAEMA and TMA site have potential for mechanized agriculture
	3 क्रेक्रे	³ ****	Both sites are rated equal
Presence of hunting and fishing	3 kakak	3 ###	Both sites are rated equal
Access to effective means of transportation	4 ፟፟፟፟፟፟	³ ###	The SAEMA area is still being serviced by the Ghana railway corporation hauling bauxite and manganese to the Takoradi harbour
Cost / access to energy (gas and electricity)	5 ፟፟፟፟፟፟፟፟፟፟፟፟፟፟፟፟፟፟ 5 ፟፟፟	4 ☆☆☆☆	The SAEMA location will be in close proximity to the offshore Jubilee oil/gas fields in the Tano basin.
Access to water for			

Both sites are rate equal



⊿ ជាជ់ជំជំជំ

operation

4 ፟፟፟፟፟፟፟፟፟፟፟፟፟፟፟፟፟፟፟፟፟፟

Fig. 3 Seismicity map of Accra-Tema Metropolitan Area (Source: Ghana Geological Survey Department).

The geotechnical characteristics of the area show that the gneiss weathers into an impermeable clay cover and groundwater abstraction, quality and quantity are already poor in the area. The main drawback is that the area lies in an active seismic zone (**Fig. 3**). The demand and cost of land is high and that the use of large tracts of land for disposal will encounter public displeasure and rejection. The low-lying topography renders the area susceptible to flooding under extreme weather conditions.

Disposal Technology assessment

The two technology options available for the disposal of tailings to be generated are the traditional slurry impoundments and thickened tailings disposal impoundments. Comparison between the two disposal technology options for potential environmental impact is shown in **Table 7**.

In the choice of thickened tailings disposal technology, the tailings can be modified (with binders) to successfully mitigate dust pollution (which is a significant environmental concern in the industry); the same cannot be said for slurry impoundments.

There is always a probability that there could be the occurrence of some form of failure. The scenario is emphasized by the fact that TMA lies relatively in an active seismic zone within the slightly to moderate isoseismals intensity zone shown in **Fig. 3** as characterized by the Geological Survey Department of Ghana (Muff & Quaye, 2006).

In the extreme case of a seismic impact, a breach or failure (which is an inherent hazard) can occur. Thickened tailings disposal technology when applied will subject the tailings to a minimal flow as there would be little or no water to aid the transportation of the tailings over long distances. In contrast to this fact, most tailings impoundments failure leads to the transport of tailings and debris over long distances with catastrophic destruction to property and the environment.

Surface and groundwater hydrology favours thickened tailings disposal technology. Generally, groundwater quality, abstractions and recharge is very

			on of the two technologies
	Thickened	Slurry	
Criteria	tailings	impoundments	Reason for score
	(A)	(B)	
		Pollu	tion criteria
Groundwater pollution risk	4 2020 A	2	Thickened tailings have little or no water association and hence problems associated with seepage to groundwater is non -existent
Flood risk	4 XXXX	2 मेंमें	In adverse weather conditions slurry impoundments are more susceptible to breach due to flood induced rise in phreatic levels than thickened tailings.
Increase turbidity risk	4 tatata	2	Red mud generally has concentration of colloidal particle content and this poses a turbidity risk when slurry impoundments are used as compared to thickened tailings where binders are used to bind and solidify these particles
Air pollution risk	4 XXXXX		Dry slurry impoundments will generate significant amount of dust
Efficiency of water resource use	4 ******	² trt	The amount of recyclable water back to process is generally higher in the case of thickened tailings technology as compared to conventional slurry impoundment. Re-handle
Size of land required	3 AAA WWW	2 XX	time and cost of pumping is also reduced Thickened tailings require a lesser disposal area as compared to the same amount of tailings in a conventional slurry impoundment
Fresh water requirement	4 क्रिकेक्रेक्रे		Since most of the water is quickly recycled back to process in the case of thickened tailings, its fresh water requirements is less than that of slurry impoundments
			characteristics
Volume of tailings	3 xxxx	2 XX	The volume of tailings produced in thickened tailing technology is low since the associate water is removed before
Stability of tailings	4 2020	3 Å Å Å	disposal Thickened tailings are very stable and have little or flow when deposited making it very stable

Table 7. Comparison of the two technologies

poor in the study areas. However, when thickened tailings disposal technology is employed the availability of recycled water to the process plant would be faster and more reliable. This will also reduce the dependence of the refinery on surface freshwater resources which serves as the main source of water apart from pipe-borne water.

The thickened tailings technology can be structured in such a way that, both disposal and reclamation can be run concurrently. This will also reduce the overall closure cost as reclamation is spread over the life of the plant.

In considering thickened tailings technology, the following basic but important steps need be followed so as to realize all the potential advantages.

The first step is to obtain a representative sample of the tailings and to determine the physical properties. This should include particle size distribution, particle specific gravity and the Atterberg limits. This is important not only for the classification of the tailings but also the effect on the rheological characteristics; of particular interest are <20 and <75 microns size fractions. The grain size distribution should be done with and without a dispersing agent. A grading curve obtained by using distilled water and de-flocculant is normally not representative of the effective-size distribution on a hydraulic beach although it provides the full range of true particle sizes. In addition, the mineralogy and chemistry of the tailings should be determined. These give an idea of the potential for acid generation. The surface chemistry also provides a guide as to the type of flocculant to be employed in thickening.

The next step is to determine the rheological properties of the thickened tailings. This must include the determination of the flow curve as well as the shear yield stress. It is important to determine the structure breakdown property by subjecting the material to a constant rate of shear until equilibrium is attained. This is relevant in assessing whether handling can cause any significant change in the rheology of the tailings. In case it does, the shear yield stress at the point of deposition must be known since this value is responsible for the profile that will be formed when the material is deposited (Fourie & Gawu, 2010). The rate of change of shear yield stress with shear rate must therefore be ascertained.

The third step is to obtain a relation between solids concentration and the shear yield stress. The importance of this is seen when developing a relationship between the depositional profile and percent solids

Finally, the desiccation behaviour must be ascertained through the establishment of soil shrinkage and water retention characteristic curves. This will enable an accurate air-entry value to be obtained. Airentry values are particularly significant for acid generating tailings in that oxygen influx into the tailings occurs at suctions exceeding air-entry values (Gawu & Yendaw, 2011). Below these values, acid mine drainage is insignificant. Additionally, an idea of the water content at which crack development will be expected to commence may also be obtained (Gawu, 2004).

CONCLUSONS

Relevant conclusions from this study are that:

A large quantity of tailings solids (about 5 million tons) will be generated by the proposed bauxite refinery plant in Ghana.

Between the two proposed locations considered, the Shama Ahanta East Municipal area (SAEMA) offers the least environmental impact risk as compared with the Tema Municipal area (TMA).

Thickened tailings disposal technology offers the best disposal technology for both locations, since a better environmental performance is expected with little or no impact to groundwater and less land and water are required.

Acknowledgment The research was funded by Ghana Chamber of Mines and the authors are grateful to them.

REFERENCES

- Achiaw N. O. (2005) Moves to redeem Nkrumah's vision as Ghana and Alcoa sign MOU for aluminium project. Daily Graphic Report, 27th January, 2005.
- Anon. (1993) Environmental Impact Assessment Report. Report by Environmental Management Associates Limited for Sammax / Ghana National Petroleum Corporation (GNPC).
- Anon. (1994) Design and evaluation of tailings dams. U.S. Environmental Protection Agency (USEPA), Office of solid waste. EPA-530-R-94-038.
- Anon. (1995) Environmental aspect of bauxite, alumina and aluminium production in Brazil. United Nations Conference on Trade and Development (UNCTAD secretariat).

- Anon. (1997) Canadian Center for Mineral and Energy Technology (CANMET). Pit slope manual: Waste embankment.
- Anon. (1998) Pollution prevention and abatement handbook Part III. Aluminium manufacturing. Towards cleaner production.
- Anderson, W. A. & Haupin, W. E. (1978) Bauxite Refining, Aluminium Company of America (ALCOA), Kirk-Othmer Encyclopedia of Chemical Technology, John Wiley and Sons, Inc., New York, USA.
- Chandler, J. L. (1987) The stacking and solar drying process for disposal of bauxite tailings in Jamaica. In: Bauxite Tailings, "Red Mud" (ed. by A. S. Wagh and P. Desai), 101-105. The Jamaican Bauxite Institute.
- Fourie A. B. (1999) The selection of sites for metalliferrous, diamond and coal residue deposits", Design of mine waste disposal systems. (ed. By G.E. Blight) (University of Witwatersrand, Johannesburg, South Africa, 14 – 18 September, 1999), 25-32.
- Fourie, A.B. & Gawu, S.K.Y. (2010) The validity of using laboratory flume data for predicting beach slopes of thickened tailings deposits. Proc. 13th International Seminar on Paste and Thickened Tailings, Toronto, Canada, 241 - 254.
- Gawu, S. K. Y. (1993) Ore petrology and geochemistry of the Ichiniso bauxite deposit, Awaso Ghana. MPhil Thesis, Kwame Nkrumah University of Science and Technology, Kumasi, Ghana.
- Gawu, S.K.Y. & Adjimah, K. (1993) A geochemical classification of the Ichiniso bauxite deposit, Awaso, Ghana. Proc. of the National Seminar on Current Developments in the Minerals Industry of Ghana, 33 – 40.
- Gawu, S.K.Y. (1997) Geochemical trends of the Ichiniso bauxite deposit, Awaso, Ghana. Ghana Mining Journal, GMJ 3 (1&2), 10 17.
- Gawu, S. K. Y. (2004) Characterizing thickened tailings for safe environmental surface placement. PhD Thesis, University of the Witwatersrand, Johannesburg, South Africa.
- Gawu S.K.Y. & Yendaw J. (2011) Moisture retention characteristics of some mine tailings, Proc. 15th African Regional Conference on Soil Mechanics and Geotechnical Engineering, Maputo, Mozambique, 360 - 365.
- Kesse, G. O. (1985). The Mineral and Rock Resources of Ghana. A. A. Balkema, Rotterdam, The Netherlands.
- Momade F.W.Y. (1991) Technological Investigations of the Kibi Bauxite: Digestion. Journal of the University of Science Technology, JUST 11 (3), 111 - 115.
- Momade F.W.Y., (2007), "The potential and technology options for refining the Kibi bauxite deposit as part of an integrated aluminium industry in Ghana", Journal of Engineering Technology, JET 1, 54 - 59.
- Muff, R. and Quaye, J. (2006) Explanatory notes for the constraint map for waste disposal sites of Greater Accra metropolitan Area with some considerations on waste management and engineered waste disposal sites. Geological Survey Department of Ghana.
- Nguyen Q. D. and Boger, D. V. (1998) Application of Rheology to solving tailings disposal problems. Int. J. of Mineral Processing, 54, 217-233.
- Nemerew, N. L. (1978) Industrial Water Pollution: Origins, Characteristics and Treatment, Addison-Wesley Publishing Company, New York.
- Vick, S.G. (1983) Planning, Design and Analysis of Tailings Dams. John Wiley and Sons, Inc. New York, USA.